# **Cordova Historic Preservation Commission**

<u>Members</u>: Jim Casement, Chair; Brooke Johnson, Sylvia Lange, John Wachtel, Heather Hall, Cathy Sherman and Nancy Bird

Meeting Agenda:Thursday, October 25, 2018 rescheduled to Dec. 6, 2018 but no quorumNEW Meeting DATE: February 6, 20195 – 5:45 p.m.

Mayor's Conference room, Lower level, Cordova Center

And via teleconference for those outside of Cordova

To access the meeting, dial 1-877-820-7676 and when prompted, Enter Conference ID number 22233

## AGENDA

- 1. Rollcall and approval of Agenda
- 2. Approval of minutes from April 5, 2018
- 3. Correction to December 14, 2017 minutes regarding terms of office
- 4. Cordova Historic buildings survey discussion

Resources to draw from include:

<u>From Fish and Copper – Cordova's Heritage and Buildings</u>, by Nicki Nielsen (1984, Alaska Historical Commission Studies in History No. 124)

<u>Alaska Historic Buildings Survey Manual & Style Guide</u> (Alaska Dept. of Natural Resources, Office of History and Archaeology, Alaska Historical Commission, 2016) *Note* that Summer *Rickman mailed us three hard copies of this guide.* 

City of Cordova old property tax records - photo samples attached

- 5. Next steps next meeting date?
- 6. Adjournment

# **Cordova Historic Preservation Commission**

Meeting Minutes – Thursday, April 5, 2018

**Members present**: Jim Casement, Cathy Sherman, Nancy Bird, and via teleconference: John Wachtel and Heather Hall. <u>Absent:</u> Sylvia Lange, Brooke Johnson.

The meeting was called to order by Chair J. Casement about 5:05 pm. The agenda was approved without objection.

#### **Approval of minutes**

Motion by Sherman, seconded by Wachtel to approve the minutes of March 1, 2018. Motion passed without objection.

#### Resolution 18-01, regarding the Commission's recommendation to Planning & Zoning on Title 18

Bird explained that the City Planner requested a resolution similar to 18-01 to forward the amendments previously recommended by the Historic Commission.

Motion by Bird, seconded by Sherman to approve Resolution 18-01. Motion adopted without objection.

#### Update regarding Certified Local Government Annual Report

A draft of the Final Report required for submittal to Summer Louthan at the State Office of History & Archaeology had been included in the March meeting packet. Bird noted that she included additions and suggestions received from Commission members in the Final Report which was submitted before the March 31<sup>st</sup> deadline. A copy of the Final Report is included with this meeting packet, for information.

## Cordova Historic building survey update - how to proceed?

There was a lengthy discussion; highlights of this and resources to use are noted below:

- City Clerk and Planner's offices have maps and property tax records.
- Skagway recently completed a "windshield survey" of 600 structures and 24 avenues with the help of six students from the Univ. of Oregon. Wachtel was one of three National Park Service staff who worked on this survey which was conducted over five full days.
- Suggested that Alaska Heritage Resource Survey forms should be completed for Cordova buildings not yet included in the AHRS database. Sherman said her office has about 130 AHRS cards that date back to Nicki Nielsen's 1984 survey.
- Inclusion of archaeological and cemetery sites was suggested.
- Suggestion to schedule a training workshop in the fall (ask the State Office of History and Archaeology for help), and perhaps, invite community elders and others interested; include high school students and try to incorporate the survey project as a community service project for high school students' participation.
- Involve additional partners, particularly the Native Village of Eyak.

It was noted that there are no funds set aside for this project. While it would be a perfect fit for a grant submittal through the Certified Local Government (CLG) grant program, it's unlikely that funds for that program will be made available in the coming year.

Follow-up actions:

- Bird said she would talk to the city clerk and planner's offices and try to get a city map with tax ID numbers for properties. She'd further explore how to combine Nielsen's property list (the appendix of her book) with a map.
- Wachtel offered to share further information on "lessons learned" from the recent Skagway survey.
- Bird also had previously offered to contact the state history office staff about the possibility of scheduling a workshop later in 2018.

#### Next meeting date

The next meeting will likely be in the fall. Bird will send all members a doodle poll to schedule the date.

#### Adjournment

Motion to adjourn by Sherman, seconded by Hall. The meeting adjourned at about 6:15 pm. These minutes were approved XXXX.

October 18, 2018

TO: Cordova Historic Preservation Commission members From: Nancy Bird

RE: Correction needed to prior minutes of Dec. 14, 2017

I've corresponded with Susan Bourgeois, City Clerk, regarding the terms of CHPC members and determined that I mistakenly thought I was appointed to a 3-year term in 2017. In fact, I was appointed to the last year of Tom McGann's 3-year term.

To correct our records, I request a motion to amend the minutes of Dec. 14, 2017 to correct the terms of office listed:

"(Note) Terms of office – <u>Bird, Lange and Wachtel expire in 12/18</u>; Hall, Sherman and Johnson expire 12/19; and, Casement and Bird expires in 12/20."

# **Cordova Historic Preservation Commission**

Meeting Minutes – Thursday, December 14, 2017

**Members present**: Jim Casement, Brooke Johnson, Sylvia Lange, and Nancy Bird. <u>Absent</u>: Cathy Sherman, John Wachtel and Heather Hall.

The meeting was called to order by Chair J. Casement about 5:10 pm. It was noted that, in mid-November, the Cordova City Council re-appointed Jim Casement to a new 3-year term on the Commission; the Council also appointed N. Bird to a 3-year term as a representative of the city's Planning and Zoning Commission (replacing Tom McGann).

(*Note*) <u>Terms of office</u> – Lange and Wachtel expire in 12/18; Hall, Sherman and Johnson expire 12/19; and, Casement and Bird expire in 12/20.

The agenda was approved without objection.

#### **Approval of minutes**

Motion by Lange, seconded by Johnson to approve the minutes of November 6, 2017. Motion passed without objection.

#### Review and approval of Final Report, Copper River Highway Milepost Guide

Motion by Johnson, seconded by Bird to accept the Final Report for Historic Preservation Fund Grant #16012. Copies of the color brochure in near-final form were distributed and the financial report and short narrative report were reviewed. Several Commission complimented Cathy Sherman for the work on this project. In further discussion, one member offered one suggestion for a minor addition to the description of "Milepost 13." She proposed that a phrase be added noting the airport's construction during World War II and noted that it could fit on the remainder of the last line of the current text (the suggested additional text might be "Airport was built during WW II." Other Commission members agreed that it would improve the brochure, but no one wants this addition to delay completion of the brochure. Consensus was to forward this suggestion to Sherman. Motion for approval of the Final Report passed unanimously.

**Final review and recommendation regarding amendments to** <u>Cordova City Code, Chapter 18.90</u> – Motion by Bird, seconded by Lange to recommend to the Cordova Planning and Zoning Commission the amendments included in the document titled "Second Draft" of amendments to Chapter 18.90, Cordova City Code.

Bird noted that the Commission had reviewed these amendments last April and requested that the prior city ordinances referenced in the code be reviewed before final approval of the proposed amendments. Copies of the 1992 ordinance amending the prior Chapter 18.90 in its entirety, and copies of 1994 and 1995 amendments were distributed to Commission members present. Bird highlighted the most substantial differences she found between the current Chapter 18.90 and the earlier versions. After brief discussion, the motion was passed without objection.

#### **Historic building surveys**

Casement invited general discussion on how we might proceed to accomplish an update to the Cordova Historic Building Survey. He noted that these surveys are supposed to be completed every 10 years, bu

the last survey covering the entire community was done in 1984 by Nicki Nielsen. Additional surveys covering smaller neighborhoods of Cordova were completed by Rolfe Buzzell in the late 1990s.

Bird noted that H. Hall had intended to attend this meeting and that she had recommended the <u>Alaska</u> <u>Building Survey Manual</u> and the <u>Hope and Sunrise Historic Building Survey Report</u>. The building survey manual was looked at online during the meeting and Bird said she'd redouble efforts to find hard copies of the Hope report and make them available to Commission members.

J. Wachtel had sent the Commission an email received just prior to the meeting suggesting additional resources that might be used to begin the building survey process. There was general agreement that

After considerable discussion, it was agreed that:

- Bird will scan the 1984 book by Nielson and share it electronically with all Commission members within a week.
- Casement will review in more detail the building survey manual and other resources suggested by Wachtel. He will consult with H. Hall and J. Wachtel and other Commission members, as time permits, and draft a template for the Commission to review at its next meeting. This template will detail what information to collect in an updated Cordova building survey.

The Commission generally agreed that this project, to update the historic building survey, could be assisted by high school students. The goal might be to create a special class for students in the 2018-19 school year. Casement believes there is support for this idea from school administrators and the current history teacher, but we need to better define what we want from the building survey and how students can contribute to it.

#### Next meeting date

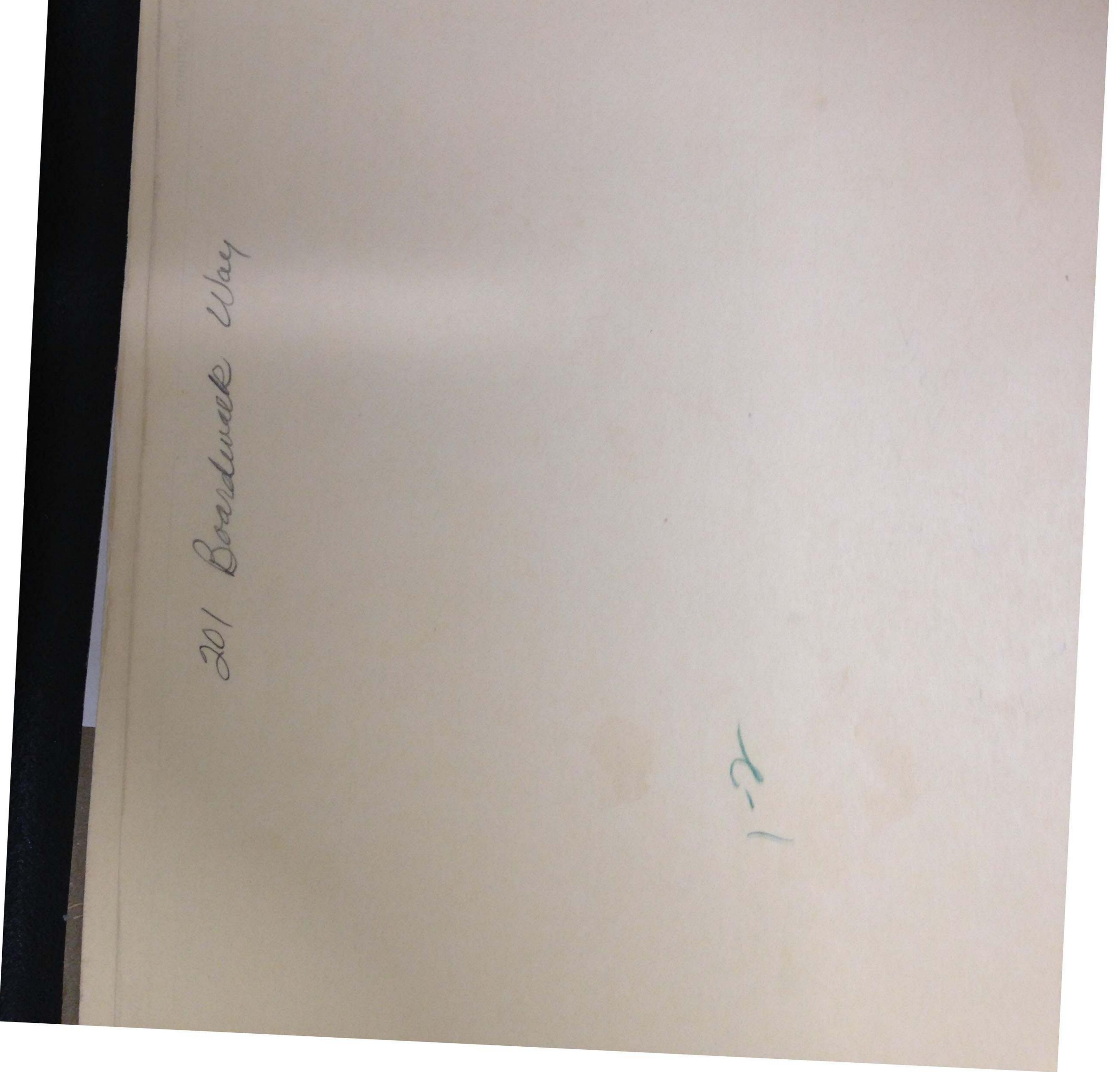
The next meeting will be in mid to late February; Bird will send everyone a Doodle poll to determine the best day and time.

#### Adjournment

The meeting adjourned at about 6:20 pm.

These minutes were approved March 1, 2018.

Lot 20 1155 828 and Lot 22, USS 828 and hot 7 Bik 6 USS 2981 1,95 in BK 13, 799 230 + 31 CALD 13 +14)





# Other Description:


TATAL

Size: 50 X100 Valuation Code:

Depth90Topography90Irregular Modification90View90Drainage90Physical Barriers90Access90Corner90Water90Sewer90	INFLUENCES:	PLUS	MINUS
Irregular Modification         View         Drainage         Physical Barriers         Access         Corner         Water	Depth		
View Drainage Physical Barriers Access Corner Water	Topography		20
Drainage Physical Barriers Access Corner Water	Irregular Modification		
Physical Barriers Access Corner Water	View		
Access Corner Water	Drainage		
Corner Water	Physical Barriers		
Water	Access		
	Corner		
Sewer	Water		
	Sewer		
Sidewalk	Sidewalk		
Paving	Paving		
Curb & Gutter	Curb & Gutter		
Other	Other		

		A REAL PROPERTY
Area: 5,000 Land Use: Plug OB Use Zone: Unit Price: 300	Owner <u>Domestic</u> & Mailing Address	Fore
Year of Valuation: Year of Valuation: Basic Land Value Plus or (Minus) Factors	Permits/ 135/ NOU \$150/mo., Fur WD BK18/250, 36	Nt
Net Price of Land 24d	Observed Physical Condition	Exter
Remarks: 1 at to face list to the assessed	BUILDING TYPE AND USE	4. EXTERIO
	Double Other	Sheat Buildi
	# Stories% Attic Finish% Basement	Stucc
14 ,45 1500 =- 2250 LAND VALUE	FrameBlock	Shak
Ap @ 160 75500 = 3300 1200	Log	Log

	Net + (_)	tette			1200	1. FOUNDATION 3.5	Mete
YEAR	Pometer Dover	ASSE	SSED VALU	IATION	REASON	ConcreteThickConc. Block	Plyw
-		Land	Bidgs.	Total	FOR CHANGE	Wood Posts	
85	EAScapper CAURed	12000	45,000	57,000			5. ROOF
84	**		A CONTRACTOR OF THE OWNER	45,000		- lou pur 50	Flat
97	**	~ ~	51	14		- 2. BASEMENT (40) - S.F.	Shir
88		15,000	33,000	48,000	Zoe, adj. Undeten 1200.	Full	Cor
						CribbedConcrete	Insu
						Outside Entrance	Me
						Rec. RoomSize	Bui
			1			Living AreaSize Fin. Walls@oodKind	Oti
1						Fin. Floor Wood Kind	
						Fin. CeilingKind	6. INTE
							Ins
						3. FRAME 4.0	Pla
						<u>224</u> Walls <u>164</u> o.c.	Plo Plo
			and the second se	and the second s		Bracina	1



	Owner Domestic & Foreign Missionary Society of Prot. Epistopol Church of MSH Mailing Address Permits # 135/ Nov 67	Kont and
• •	PIDOMO. FURN + AU	21100
	Deserved Physical Condition       Exterior       FARE+       Interior       Foundation         SUILDING TYPE AND USE       4. EXTERIOR       6. INTERIOR (Continued)       7. Floors (Continued)       7. Floors (Continued)         Single	His Bas in His Bas and
1 1 1	Frame     Shakes     Kind     Basement     3     20'3'4'     Bed Room A. TILE       Concrete     Block     Bricktex     Ist Floor     1     IST Floor     1       Log     Indextex     Indextex     Indextex     Indextex     Indextex	6

And and a second s 1. FOUNDATION Concrete \_\_\_\_\_Thick Conc. Block \_\_\_\_Wood Posts \_\_\_\_\_ Skids \_\_\_\_\_ Wood Sills \_\_\_\_\_ - and Meer 2. BASEMENT \_\_\_\_Partial \_\_\_\_\_S.F. Full\_\_\_\_ \_\_\_\_Cribbed Concrete Outside Entrance \_\_\_\_\_ Rec. Room \_\_\_\_\_Size Living Area Size Fin. Walls and \_Kind Fin. Floor wood Kind \_\_\_\_Fin. Ceiling\_\_\_ Kind Statements and a statement of the statem 3. FRAME 4.0 Walls 16 0.0.

Log Siding \_\_\_\_\_ \_Metal \_\_\_\_\_ \_Plywood \_\_\_\_\_ -----5. ROOF 3.0 \_Flat \_\_\_\_Gable \_\_\_\_Hip Other \_\_\_\_\_Kind Shingle \_Shakes \_\_\_\_\_ Composition # \_\_\_\_Shingle Insulation \_\_\_\_\_ Kind \_Tar Paper \_\_\_\_\_ Hum Kind Metal \_\_\_\_\_ Built-up \_Other \_\_\_\_\_ 6. INTERIOR 4.0 Insulation Board -Plasterboard \_\_\_\_Plaster \_\_\_\_

\_\_\_\_\_Slab 3rd Floor Attic Total # Grade of Floor Plan P A G Ceiling Height Basement \_\_\_\_\_ \_1st Floor \_\_\_\_\_ 2nd Floor \_\_\_\_\_ Attic \_\_\_\_\_ Grade of Kitchen \_\_\_ P \_\_\_A \_\_\_G Oven Built-in \_\_\_\_\_\_ 1st Floor \_\_\_\_\_Type\_ Range Built-in \_\_\_\_\_ Bath Room Finish Attic Stairway \_\_\_\_\_ Attic Unfinished \_\_\_\_\_ Attic Useful \_\_\_\_\_ % Number Dormers \_Shed Type \_\_\_\_\_ Size .Gable \_\_\_\_

8. HEAT 200 Stove -Oil Furnace 9. PLUMBING (Continued) \_\_\_\_Coal \_\_\_\_\_Stoker and the second s Hot Water \_\_\_\_Hot air Forced \_\_\_\_\_ \_\_\_\_Sewer Source \_\_\_\_Radiant \_\_\_\_\_ 10. ELECTRICAL 3.5 \_\_\_\_Space Heater \_\_\_\_\_Kind \_Wired \_\_\_\_ \_\_\_\_Floor Furnace \_\_\_\_\_ 220 Service \_\_\_\_Number of Chimneys \_\_\_\_\_ TOTAL GRADE \_Kind \_\_\_\_\_ 3.10 NUMBER OF FIREPLACES 11. GARAGE \_Basement \_\_\_\_\_ 12×24 Alum and the second s A bergit 9. PLUMBING le Alaal 2880 Grade 12 PORCHES \_\_\_\_# Tubs\_w/shower \_\_\_\_\_# Toilets \_\_\_\_\_\_ Elizaber 5.5x7 = 340' \_\_\_\_# Basins \_\_\_\_\_# Kitchen Sinks \_\_\_\_ Size - # Shower Stalls

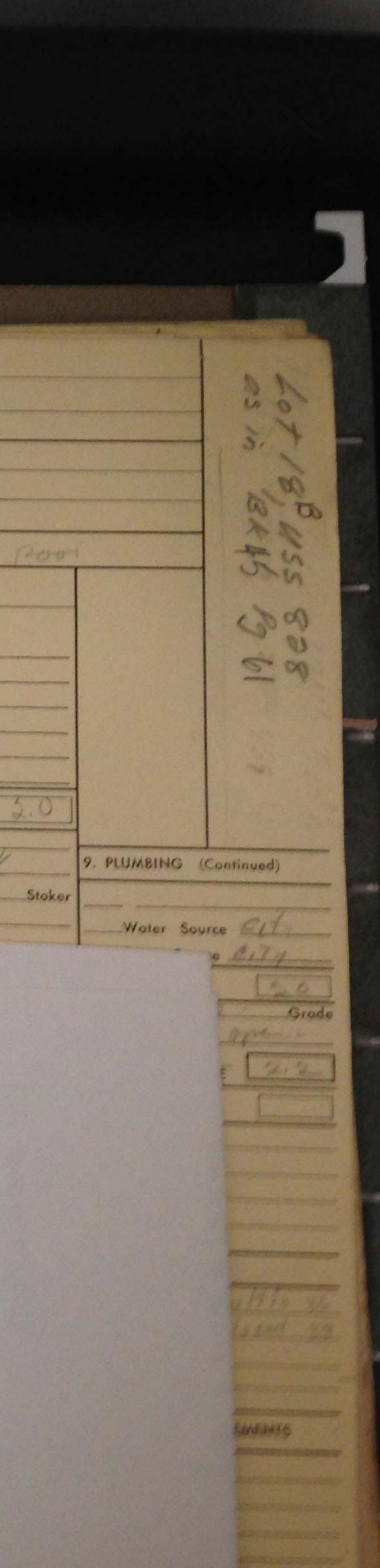
Grade

		0.61	and the set of the set			the second division of		-OILC	and the second sec		A REAL PROPERTY OF		
	_Bracing		Masonry _		7. F	LOORS	-	0	# Hot W	ater Tanks		12 X400	
2401	_Roof	O.C.		neling				10	30 # Gallon	s Kind		13. YARD IMI	PROVEMENTS
2.87	Floor Ada			VARNIShad		lst Fl	loor			San Barris			
2 8 4	C III	O.C.			-		ed				-		
-	_Ceiling6	O.C.					Size	12 - 12 Mar 14					
	_Other		Unfinished		- 11	211							
			Open Stud						# Laundry	the second se			
Other	r Buildings	Area	Floor	Roof Interior		22.22	loor	_0.c.   _	Total Num	ber Fixtures			
	12 101 2	8801			Heat	Plumb	Unit Cost	Add	ds & Deducts	Repl. Cost	Age	Condition	Building Cost
	the course of		Norte	Bable open	unne	12ante	3.75			1080	_		
								1 23				= 60 m	432
	BUILDING V	ALUE CALCI	ULATION	OPERA	TIONS	AND PROC	EDURES					ling and the second sec	
Item		Unit				med By	the second se			BUILDING AR	EA CAI	LCULATION	
No.	Area or Quar		Total	Inspection		p duri		Flo	or or Part	Square Feet	- Gro	ound Area	
	1 00			Classification	n	0 1/68 6	11 11-10-01	1	or or ran	Width		Length	Area
1	600	16.37	9,822	Calculation	LAB	P 100 0	7	1t	1_13	20		30	600
,6				Review					and the second s				
1,5	Flu. Can	0			TION	ND. ORCOL			1.				
	900 A @ 35	P	34,200		Alfah Charles	fur carca	LECENICE	100 m					
-+	Les in C 20		STI	- COST LES	SS PHY	rs	0 %						
						020	10/10	Notes:			0	1	1
	ADDITIONS A	ND DEDUCT	TIONS	COST LES	SS OBS	- int	25 %	13.P	3 Jurell	Lee Lose	J. J.	2 13	Sunt
1	Brut		1950	DEPREC.	VALUE	14	116%	Parc	is perils	Jakar	dail	Frence	
- A	Bourt hiering			DEPERT	20.00	E Want		Peri	meter			Scal	e 1/4" - 5 1
Contrast 10				DEPREC. C	JUST	Q Se	118	A started	THE REAL PROPERTY OF				

MARKET 3,6, F+ 800 Sance Miter ٠ ail touk 600 SF 1. 850 10,200 3Fiz 7 50 Kisuis 1 4 12 astratanet El pelas 39 331 130 E.R. X 80 GMM \$0,400 3 20 4-24,10 2 SUMMARY OF APPRAISED VALUE 25.5 10-19-76 P. m .60 Principal Building Appraisal 10,2009800 5122 Other Principal 00 23 Buildings Appraisal 55 7 Accessory Buildings

nu kin plant, cuil, un 11 Bulance good Kit, tile 6 les, all cuil balit in Marge 6 Cabby ext unhin Bath trim & wall milplastic tile shower and ailing Address flowr in ermits Unhin store room & barn room ND 45, BIG 13, Pg 283, C. resamon pserved Physical Condition ILDING TYPE AND USE Single \_Concrete \_ Double Other # Stories Insulation Attic Finish Stucco Basement Frame \_\_\_\_ \_Shakes \_ \_Concrete \_ Bricktex \_\_\_\_ Block Log \_\_\_ Tr, c. Log \_\_\_\_ Log Siding - ----Metal FOUNDATION \_Plywood \_ \_Concrete \_ \_Thick Conc. Block Wood Posts 20/ \_Skids ' 5. ROOF Woo 4 BASE Fyll Crit Con Qui Rec. dávin Fin. Ain. Fin. P. 6. 51 Aplanto

wner the part + Creasser patricia Property Address Date Built 1918 R-213 Exterior Fair 2000 Interior Fair Room 4. EXTERIOR 3.0 6. INTERIOR (Continued) 7. Flo Foundation 7. Floors (Continued) Block Trim Salety Kind FINISH Sheathing \_\_\_\_ Kind Grade P \_\_\_\_A \_G Wood \_Building Paper \_ Concrete Kind Bath Number Number Floor Rooms Baths Living Room Siding drag Kind Basement Bed Room 1st Floor 2nd Floor 8. HEAT Slab 3rd Floor Stove \_\_\_\_ Attic Oil Furnace 1/1 Total # \_Coal \_\_\_\_ Grade of Floor Plan P. Hot Water Ceiling 120



#### Wachtel, John <john\_wachtel@nps.gov> To: Nancy Bird <nbird5800@gmail.com>

Cc: Cathy Sherman <acm@cityofcordova.net>, Jim Casement <jcasement@gci.net>, HEATHER HALL

<h2skidogsak@gmail.com>, Brooke Johnson <brooke.johnson@eyak-nsn.gov>, Sylvia Lange <sylviaRL@me.com>, Susan Bourgeois <cityclerk@cityofcordova.net>, mbriggs@cordovamuseum.org

All,

As a follow up to last Thursday's informal conversation regarding the Historic Buildings Survey, I wanted to share some thoughts and resources.

 The project should follow the guidance outlined in the Alaska Office of History and Archaeology's Alaska Building Survey Manual. I believe Nancy has a few hard copies of this document that Summer Louthan sent her way.
 More specifically, the Reconnaissance Survey mentioned on page 3, which should document:

https://mail.google.com/mail/u/1?ik=24b197d239&view=pt&search=all&permthid=thread-a%3Ar6511845032925403953&simpl=msg-a%3Ar600588059... 2/4

#### 11/1/2018

Gmail - Cordova Historic Preservation Commission Mtg Packet for Oct. 25, 2018

- The kinds of properties looked for
- The boundaries of the area surveyed
- the method of survey, including the extent of survey coverage
- the kinds of properties present in the surveyed area
- specific properties that were identified, and categories of information collected
- Places examined that did not contain historic properties
- · The survey method could be done "by hand" or by using electronic data collection methods
  - I'd recommend electronic for the sake of organization and ease of collection. Software such as GeoJot+ Core have mobile device apps that can tag the photos with Latitude and Longitude, but there are many others.
- Appendix A of the Survey Manual shows a sample building form filled out.
- It would certainly be fruitful to have some sort of meeting in Cordova to inform the public and any volunteers about what a survey is and why we would be conducting one in town. Perhaps Summer Louthan or myself could present and lead a discussion on this topic. I'll put in a request for a visit to Cordova next year.
  - Public engagement is KEY early on in these projects. If residents aren't adequately notified that people will be going around and taking pictures of their houses (even in public spaces), there can be serious backlash. Local radio spots, newspaper ads, and possibly mailers notifying residents and businesses of the project months or weeks in advance should be considered a requirement, not just a courtesy. We learned this the hard way in Skagway...
  - If this is done with help from students and volunteers, we would want to have a short "workshop" session alongside the presentation. We could pick a couple of sample buildings around town to get a feel for how to "record" the key information on various buildings.
- An excellent case study on a modern approach by the Savannah National Historic Landark District (SNHLD) can be found here. This is a sort of hybrid condition assessment and reconnaissance survey. They actually describe in detail their methods, devices and software used, and show the finished product. A really fantastic example of a clear and concise project, although more intensive than what we may be looking for.

That's my stream of consciousness for the day. Hopefully we can get a call in before the year ends! [Quoted text hidden]

John Wachtel Historical Architect

Alaska Regional Office National Park Service 240 West 5th Avenue Anchorage, AK 99501

office 907.644.3459 cell 515.249.9103 john\_wachtel@nps.gov

	Block/Survey #s	Lot No.	Street Address		Latitude Longitude	USGS quad Cur	rent Owner - 2019 Past Owners of Significan	e Date Built	Engibility?	Type, Style	Architectural description	Remarks	Evaluation for National Register
	Block 1, U.S. Survey 449, 1908 Cordova Townsite						* Owners in 1981						Historic Context & Statement of Significance
	Block 1, U.S. Survey 449, 1908	1	401 First St.				Ken, Robt., Barb. Van Brocklin	ca. 1925		Commercial			instance context of statement of significance
	Cordova Townsite Block 1, U.S. Survey 449, 1908	- W1/2 2	104 West Davis				James & Mae Van Sant	1919		Commercial		Moved to W1/2 of lot in 1920's	
	Cordova Townsite Block 1, U.S. Survey 449, 1908	6,7	408 First Street				Steve & Dorothy Cooper	1908-09		Apt. Bldg.			
	Cordova Townsite Block 1, U.S. Survey 449, 1908	N 40' 11	409 West Davis			·	H. John Denault III	1910-11		Home - 4 eaves, RR type		"Nob Hill Athletic Club"	
	Cordova Townsite Block 1, U.S. Survey 449, 1908	S 60' 11	105 West C Ave.			·	J. Guerske & Nasello, estate	by 1911		Home - 4 eaves, RR type		Former A.J. Adams home; former	
	Cordova Townsite Block 1, U.S. Survey 449, 1908 Cordova Townsite	13 S1/2 to 16	109 West C. Ave.				Gerald & Rena Johnson	by 1911				Assembly of God Church	
				1		I							
	Block A, U.S. Survey 449 Block A, U.S. Survey 449	NW Port: 1	102 Davis	1 1		· · · · · · · · · · · · · · · · · · ·	R.J. Kopchak	1	I	Cottage			
	Block A, U.S. Survey 449	SE Port. 1	104 Davis				Harry & Devena Curran	1917		Cottage			
	Block A, U.S. Survey 449	SW Port. 1	100 Davis				John Barth, c/o Paul Morris	est. 1925		Cottage			
	Block A, U.S. Survey 449	E 24' 2	108 Davis				C. Ross & Sheelagh Mullins	ca. 1927		Cottage			
	Block A, U.S. Survey 449 Block A, U.S. Survey 449	W 24' 2	106 Davis				Ann Hodnett	est, 1918		Cottage		1	1
	Block A, U.S. Survey 449 Block A, U.S. Survey 449	N 60' 3,4	110 Davis				Jack & Paula Lamb	1917		House		1	1
	Block A, U.S. Survey 449 Block A, U.S. Survey 449	N1/2 5	114 Davis	1			Carroll & Mabel Kompkoff	1910		House	1	1954 addition	1
	Block A, U.S. Survey 449 Block A, U.S. Survey 449	N 33' of \$1/2 5	114 Davis 116 Davis	1			Doug & Janice Van Hala	ca. 1917-20's		nouse	1	1554 audition	1
	Block A, U.S. Survey 449 Block A, U.S. Survey 449	S 27' 5	118 Davis Ct.				Maylan & Lila Johnson	ca. 1920's					
	DIOLN A, U.S. SUIVEY 449	51.2	118 Davis Ct.	1	1		Maylari & Lila Johnson	G. 1920 S	t	1	1	1	1
	Block 2, U.S. Survey 449		- 1	· · · · ·	1	· · · · · · · · · · · · · · · · · · ·						r	1
	Block 2, U.S. Survey 449	30	505 First St.				Gail & Frank Steen	1929		Commercial			
	Block 2, U.S. Survey 449	29	507 First St.				Smith Tower, Inc.	1920's		Commercial			
	Block 2, U.S. Survey 449	28	509 First St.				Cordova Labor Hall Assn.	by 1911		Commercial			
	Block 2, U.S. Survey 449	24-26	513 First St.			ı	Nat. Bank of Ak, Cord. Br.	1920		Commercial		Concrete Lathrop Bldg, 1951 fire destroyed all but shell	
	Block 2, U.S. Survey 449	17	531 First St.				Richard Schultz, Major Freema Leroy Harris	<sup>1,</sup> 1908		Commercial		Two stories on First St., more stories on Front St. due to hill terrain	
	Block 3, U.S. Survey 449 Block 3, U.S. Survey 449	26.27	621 First St.	1			Pioneer Igloo #19	1928; 30's		Log Cabin		Frame addition	
	Block 3, U.S. Survey 449 Block 3, U.S. Survey 449	20-26	627 First St.			(	Pierre & Zelda DeVille	ca. 1930's		House		Frame addition	
	*	20-20	027 Flist St.	1		I	Fielde & Zeida Deville	cu. 1550 5		House			
	Block F, U.S. Survey 449				1	· · · · · · · · · · · · · · · · · · ·	1				1	1	1
	Block F, U.S. Survey 449	D,E	702 Front St.				Jeremy J. Kelly			Frame Home		Totally remodleled. This is the last "red light district" bldg. left.	
	Block 6, U.S. Survey 449												
	Block 6, U.S. Survey 449	10	618 First St.			i – – – – – – – – – – – – – – – – – – –	David & Wanda Parameter	late 1920's		Home			
	Block 6, U.S. Survey 449	9	616 First St.				Henry & Mariam Wiese			Commercial		Extensive changes; unclear how much of	
		8	614 First St.			· · · · ·	Fed. Norwegian Luth. Young	1908-19				1908-10 structure remains.	
	Block 6, U.S. Survey 449		604 First St.				People	1908		l			+
							William L. Reid			Commercial		Cordova House; 3rd story 1910 Alaskan Hotel; 3rd story 1910	
	Block 6, U.S. Survey 449	3,4				·							
	Block 6, U.S. Survey 449 Block 6, U.S. Survey 449	3,4 1,2	600 First St.				Lew Cochran, Jr.	1908		Commercial		Plusion note, sid story 1510	
_										Commercial		priorian more, site story 1910	
	Block 6, U.S. Survey 449 Block 7, U.S. Survey 449 Block destroyed by May 1963 fire	1,2	600 First St.				Lew Cochran, Jr.	1908			I		
	Block 6, U.S. Survey 449 Block 7, U.S. Survey 449 Block destroyed by May 1963 fire Block 7, U.S. Survey 449	1,2 26 less 9'	600 First St. 513 Second St.							Commercial Warehouse Garage Office		Survived the fire Early Forestry building relocated to	
	Block 6, U.S. Survey 449 Block 7, U.S. Survey 449 Block destroyed by May 1963 fire Block 7, U.S. Survey 449 Block destroyed by May 1963 fire	1,2	600 First St.				Lew Cochran, Jr. C.T. Davis & Sons, Inc.	1908 1940's		Warehouse		Survived the fire	
	Block 6, U.S. Survey 449 Block 7, U.S. Survey 449 Block destroyed by May 1963 fire Block 7, U.S. Survey 449	1,2 26 less 9'	600 First St. 513 Second St.				Lew Codran, Ir. C.T. Davis & Sons, Inc. Weinrich's Inc.	1908 1940's 1909-10		Warehouse Garage Office		Survived the fire Early Forestry building relocated to	
	Block 6, U.S. Survey 449 Block 7, U.S. Survey 449 Block destroyed by May 1963 fire Block 7, U.S. Survey 449 Block destroyed by May 1963 fire	1,2 26 less 9'	600 First St. 513 Second St. 519 Second St. 400 First St.				Lew Cothran, Jr. C.T. Davis & Sons, Inc. Weinrich's Inc. Mt. McKinley Lodge No. 183 -	1908 1940's 1909-10		Warehouse		Survived the fire Early Forestry building relocated to	
	Block 6, U.S. Survey 449 Block 7, U.S. Survey 449 Block destroyed by Moy 1963 fire Block 7, U.S. Survey 449 Block destroyed by Moy 1963 fire Block 8, U.S. Survey 449	1,2 26 less 9'	500 First St. 513 Second St. 519 Second St.				Lew Codran, Ir. C.T. Davis & Sons, Inc. Weinrich's Inc.	1908 1940's 1909-10		Warehouse Garage Office		Survived the fire Early Forestry building relocated to current location in 1960's	
	Block 6, U.S. Survey 449 Block detroyed by Moy 1963 fire Block 7, U.S. Survey 449 Block 7, U.S. Survey 449 Block 4 destroyed by Moy 1963 fire Block 8, U.S. Survey 449 Block 8, U.S. Survey 449	1,2 26 less 9'	600 First St. 513 Second St. 519 Second St. 400 First St. 412 First St.				Lew Cothran, Jr. C.T. Davis & Sons, Inc. Weinrich's Inc. Mt. McKinley Lodge No. 183 - & M. Masons Avel & Stella Janon	1908 1940's 1909-10		Warehouse Garage Office Fraternal Lodge Commerical		Survived the fire Early Forestry building relocated to current location in 1960's Stucco bldg.	
	Block 6, U.S. Survey 449 Block 7, U.S. Survey 449 Block decloyed by May 1863 fire Block 7, U.S. Survey 449 Block 8, U.S. Survey 449 Block 8, U.S. Survey 449 Block 8, U.S. Survey 449 Block 8, U.S. Survey 449	1.2 26 less 9' 21-25 1 7 8	600 First St. 513 Second St. 519 Second St. 400 First St. 412 First St. 414 First St.				Lew Cothran, Jr. C.T. Davis & Sons, Inc. Weinrich's Inc. Mr. McKinley Lodge No. 183 - & M. Maxons Avel & Stella Jamon John & Mind Jamo Dinnen	1908 1940's 1909-10		Warehouse Garage Office Fraternal Lodge Commerical Commerical		Survived the fire Early Forestry building relocated to current location in 1960's Stucco bldg. Much rebuilding after fire	
	Block 6, U.S. Survey 449 Block 7, U.S. Survey 449 Block 7, U.S. Survey 449 Block 7, U.S. Survey 449 Block 8, U.S. Survey 449	1,2 26 less 9'	600 First St. 513 Second St. 519 Second St. 400 First St. 412 First St.				Lew Cothran, Jr. C.T. Davis & Sons, Inc. Weinrich's Inc. Mt. McKinley Lodge No. 183 - & M. Masons Avel & Stella Janon	1908 1940's 1909-10 1925 1908-40;5 1908		Warehouse Garage Office Fraternal Lodge Commerical		Survived the fire Early Forestry building relocated to current location in 1960's Stucco bldg.	
	Block 6, U.S. Survey 449 Block 7, U.S. Survey 449 Block decloyed by May 1863 fire Block 7, U.S. Survey 449 Block 8, U.S. Survey 449 Block 8, U.S. Survey 449 Block 8, U.S. Survey 449 Block 8, U.S. Survey 449	1.2 26 less 9' 21-25 1 7 8	600 First St. 513 Second St. 519 Second St. 400 First St. 412 First St. 414 First St.				Lew Cothran, Jr. C.T. Davis & Sons, Inc. Weinrich's Inc. Mr. McKinley Lodge No. 183 - & M. Maxons Avel & Stella Jamon John & Mind Jamo Dinnen	1908 1940's 1909-10		Warehouse Garage Office Fraternal Lodge Commerical Commerical		Survived the fire Early Forestry building relocated to current location in 1960's Stucco bldg. Much rebuilding after fire	





GOVERNOR BILL WALKER

# **Department of Natural Resources**

DIVISION OF PARKS & OUTDOOR RECREATION Office of History & Archaeology

> 550 West 7<sup>th</sup> Ave., Suite 1310 Anchorage, Alaska 99501-3565 Main: 907.269.8721 http://dnr.alaska.gov/parks/oha

June 5, 2018

Dear CLG Historic Preservation Commission Staff,

The Alaska State Historic Preservation Office (SHPO) would like to share with you this publication, *Design Review With Limited Resources: How Local Commissions Can gain the Resources of Professional Preservationists without Hiring Full-Time Staff*.

This publication was authored by Robin Zeigler, a trainer liaison for the National Alliance of Preservation Commission's (NAPC) Commission Assistance Mentoring Program (CAMP) and historic zoning administrator for the Metro Historic Zoning Commission in Nashville, TN. Produced in partnership with Middle Tennessee State University's Center for Historic Preservation, the publication explores the variety of methods that commissions without professional preservation staff use to conduct design review. Design Review with Limited Resources is available to download at no cost through NAPC website at https://napcommissions.org/technical-assistance/.

The guide came about after an educational session to brainstorm the future of staffless commissions at FORUM 2016, in Mobile Alabama. For those of you attending FORUM this July, in Des Moines, Zeigler will lead an educational session on this topic.

We hope you find this resource to be useful

Sincerely,

Summer Louthan Certified Local Government Coordinator